Contents

- 1. What is Map Creator (pages 3-5)
 - Overview and how to access and log-in
- 2. Checking the Current Map Content in Map Creator (page 7)
- 3. Map Edits that can be made in Map Creator (pages 9-14)
- 4. Map Feedback for edits that can't be made in Map Creator (page 16)
- 5. Ticket Tracking (page 18)
- 6. FAQ (page 20)



1. What is MAP CREATOR?

What is Map Creator?

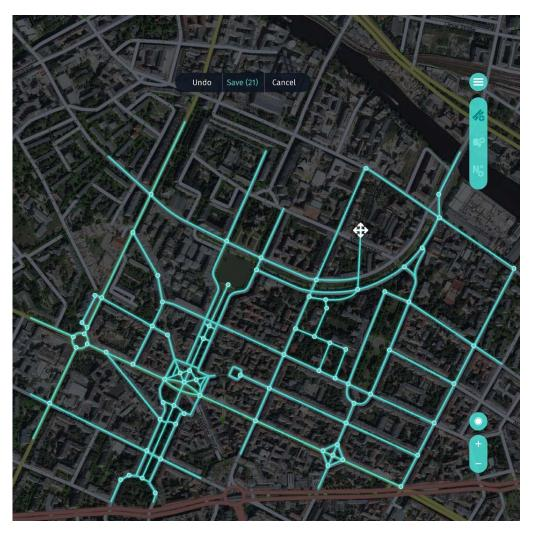
A <u>live map</u> tool that allows:

- **1. Checking** the freshest map content.
- **2. Editing** map content.
- **3. Submitting** map feedback if edits cannot be done. (=customer ticket)

*PLEASE NOTE:

When a change has been complete in HERE Maps – it likely will not correspond to the current or upcoming map update for your navigation system. Map updates – particularly physical map updates – typically have a year of lead time for the map compilation and testing process

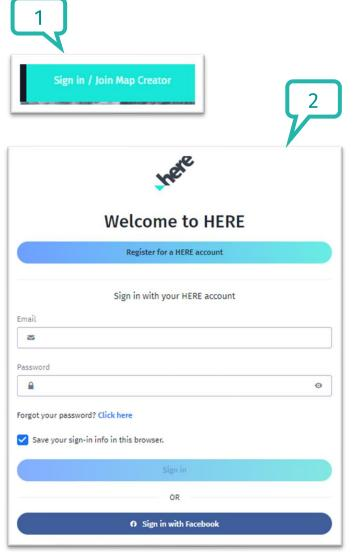
https://Map Creator.here.com



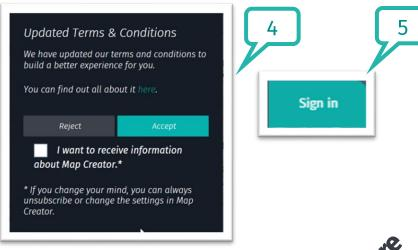


How to access to Map Creator?

- 1. Go to https://Map Creator.here.com
- 2. Register for a HERE account.
- 3. Confirm your email.
- 4. Accept Terms & Condition.
- 5. Sign in.



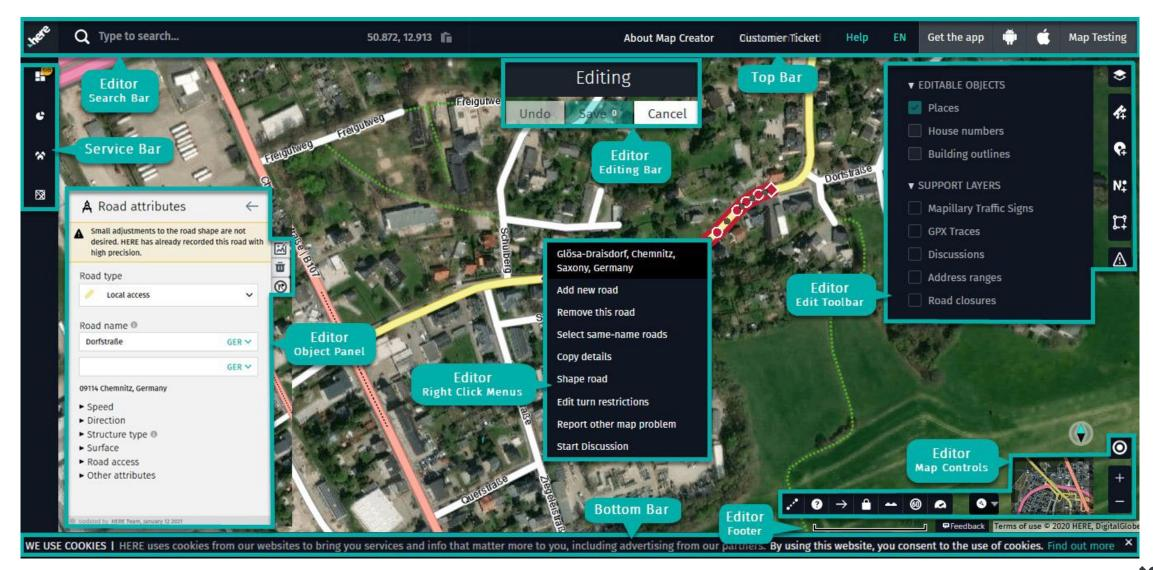




Here

2/21/2025

Overview – (Please note some menus may differ in your view)



5 2/21/2025

2. Checking the current/freshest map content

Checking the freshest map content



3. Map Edits that can be made in Map Creator

Please note that you must zoom in to enable map edits!

Editable **features**:

- 1. Roads
- 2. Place (=POI)
- 3. Addresses (=House Numbers)
- 4. Building outlines

Edition types:

- 1. Modification
- 2. Addition
- 3. Deletion

Right click on the location where you want to add a new feature.

2 Rue Jacques Offenbach, 75016 Paris, France

Add new road

Add new place

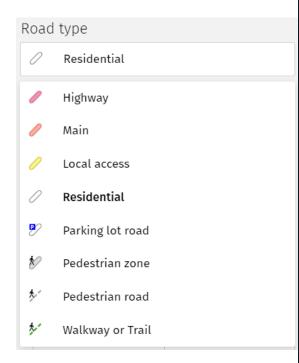
Add new house number

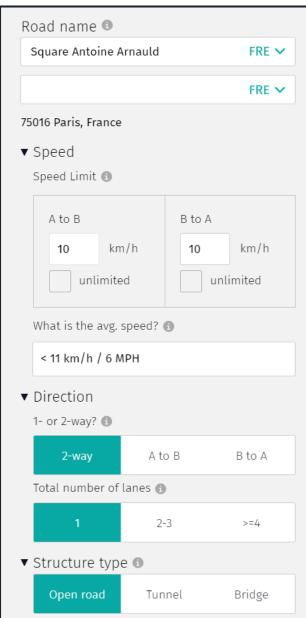
Add new roundabout

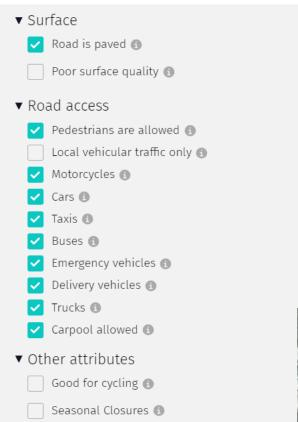
Add new building outline



ROADS ATTRIBUTES

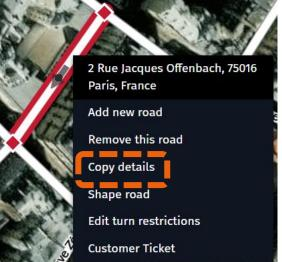






Is Slippery 🕦

Note you can also copy the attribute of a feature and paste it to another one (see below).





ROAD GEOMETRY

#1 - Adjust the geometry

- 1. Left click on the road
- 2. Move the shape points.

#3 - Adding a new geometry

- Right click => Add New Road
- 2. Left click to add shape points
- 3. Double Left click to end the geometry (or click on End road).
- 4. Edit the road attributes

#2 - Disconnect the geometry

- 1. Right click on the road
- 2. Right click on the end of the road.
- 3. Select Remove junction

#4 - Add a roundabout

- 1. Right click on the location, <u>close to the</u> <u>road</u> (but not on the road).
- 2. Select Add new roundabout
- 3. Move it to the right place.
- 4. Adjust the size.
- 5. Disconnect geometries if needed.
- 6. Reconnect geometries if needed.



ROAD **RESTRICTIONS**

- 1. Click on the road segment.
- 2. Right click on the end of the road red square).
- 3. Select

Edit turn restrictions

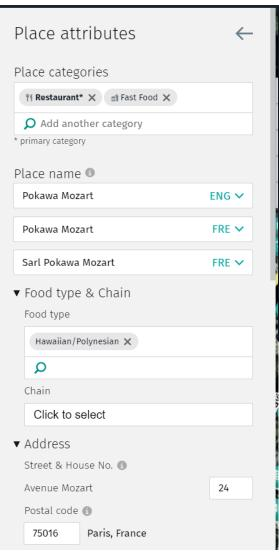
4. Click on the sign to add /remove access to the connected roads.



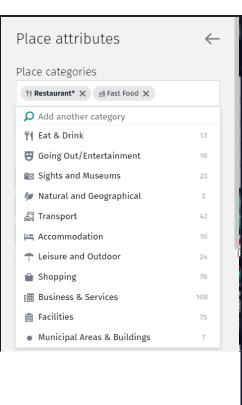


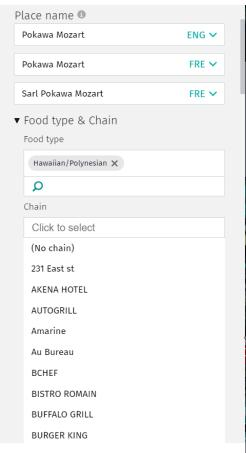
12

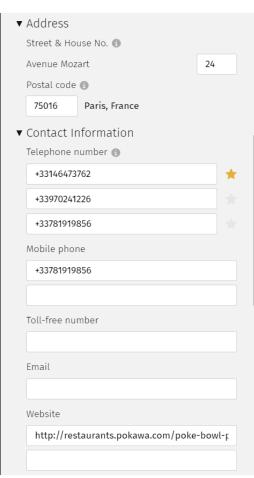
PLACES **ATTRIBUTES**



13







Opening hours ①				
Open during s	selected	hοι	ırs	
Open all the t	ime			
No opening h	ours ava	ilab	le	
✓ Monday	18:00]-	22:30	•
	11:00]-	14:30	0
Tuesday	18:00]-	22:30	•
	11:00]-	14:30	0
∨ Wednesday	18:00	-	22:30	•
	11:00	-	14:30	0
Thursday	18:00	-	22:30	•
	11:00	-	14:30	0
F riday	18:00	-	22:30	•
	11:00]-	14:30	0
✓ Saturday	18:00	-	22:30	•
	11:00	-	14:30	0
Sunday	18:00]-	22:30	•
	11:00]-	14:30	0
Wheelchair access	sible? 🖪			

O No wheelchair access


2/21/2025

- 1. Move the mouse over the Place.
- 2. Select the appropriate Place.
- 3. Edit attributes



ADDING A PLACE

- 1. Right click on the location.
- 2. Edit the attributes.
- 3. Adjust the location of:
 - Routing Point
 - Display Location



4. Map Feedback (for edits that can't be made in Map Creator

Map Feedback (=Customer Ticket)

Designed only for what can't be edited.

- 1. Right click on the location
- 2. Select a problem <u>category</u>.
 - Products (other content not visible in Map Creator, e.g. 3D, Safety cameras, etc.)
 - Road Network (Height, Toll Costs, Ferry)
 - Signs (Speed Limits, Truck restrictions, other road signs)
 - Road (Attributes and restrictions)
 - House Numbers
- Select a problem type.
- 4. Provide a textual description of the issue.
- 5. Add evidence (optional): image or Word document.



- Administrative
- Building
- Inappropriate content
- Outdoor
- Satellite Images
- Other

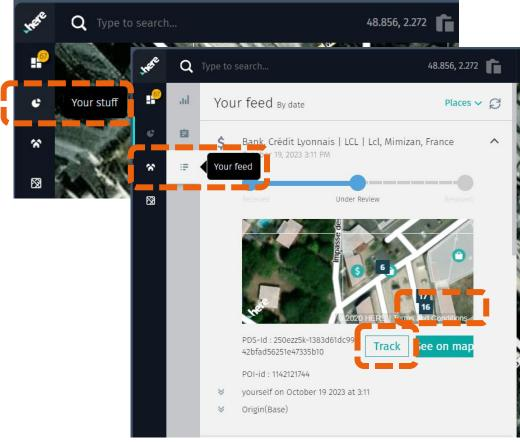


6. Ticket Tracking

Ticket Tracking

- The status of your map Edit/Feedback is visible in the menu Your Stuff > Your Feed.
- They are categorized by feature type :
 - Received
 - Under review
 - Resolved/Rejected

• To receive email notifications of status changes, please click on the **Track** button.



7. Frequently Asked Questions

Frequently Asked Questions

1. Can I access to Map Creator from HERE WeGo?

Yes. Go to https://wego.here.com/ > Your profile > FAQ > Map Creator.

2. Are reference manuals available?

Yes. They are available in the Help menu of Map Creator.



- 3. Can I reopen a Map Edit/Feedback if I disagree with the resolution? Yes. Go to Your stuff> Your feed > Click on "Reopen".
- 4. Are my inputs verified before being integrated?

Yes. A moderation process crosschecks input with other sources. This can take weeks or months



Yes. Look for "HERE Map Creator" on Apple Store / Google Play.







20